


Road Safety Performance Local Government Roads 2014-2018



Gascoyne Region

Road Network

	Length		Travel / Use	
State Roads	3,625 km ¹	46%	962 MVKT ²	85.13%
Local Roads	4,214 km	54%	223 MVKT ²	14.87%

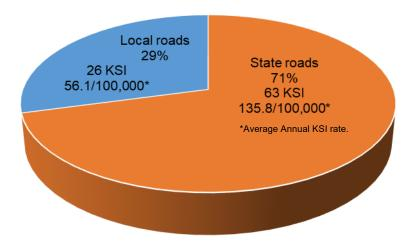
¹ State Roads Length is for the Mid-West-Gascoyne MRWA region.

3 Nilled (Local roads)

23 悄

Seriously injured (Local roads)

Killed and Seriously Injured

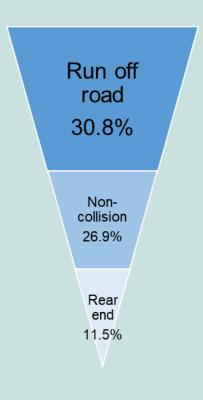


Average Annual KSI Rate by Region



Source: Government of Western Australia, Road Safety Commission, October 2020, unless otherwise stated. Data to be read in conjunction with supporting notes.

Priority Treatment Areas





² MKVT data from ABS via MRWA and is for 2020. Originally cited by the Road Safety Commission.

Killed and Seriously Injured by LGA

LGA	Killed	Seriously injured	KSI
Carnarvon	3	11	14
Upper Gascoyne	0	5	5
Shark Bay	0	4	4
Exmouth	0	3	3
Total	3	23	26

Crash Type

Crash Type ²	KSI	% KSI Crashes
Non-collision	7	26.9%
Off Carriageway, Hit object	7	26.9%
Rear End	3	11.5%
Hit Animal	2	7.7%
Other	2	7.7%
Right Angle	2	7.7%
Hit Object	1	3.8%
Hit Pedestrian	1	3.8%
Off Carriageway, Non-collision	1	3.8%
Total	26	100%